



SEPTA Forward:

SEPTA Bus Revolution

Virtual Community Conversation:

Northeast Philadelphia

Agenda

- 1 Welcome
- 2 Introduction to SEPTA's Bus Revolution
- 3 Draft Bus Network
- **4** Outcomes and Benefits
- **5** Next Steps




Your ride is about to get easier.

See how SEPTA's bus network is changing!



Welcome





Ice Breaker time!

Share in the chat:

Your name and neighborhood

Registration Question:

What bus route(s) do you take most frequently?

- 14 Oxford Valley and Neshaminy Mall to Frankford TC
- 58 Neshaminy Mall and Somerton to Frankford TC
- 20 Philadelphia Mills to Frankford TC
- 28 Torresdale & Cottman to Fern Rock TC



SEPTA Bus Route 14 (south portion; Neshaminy to Frankford TC)

Purpose of our Conversation Today

We're here together to:

- Catch you up on the Bus Revolution
- Discuss how Draft Network would affect travel in Northeast Philly
 - Presentation & Interactive Map
 - Q&A Ask us about your route! (Chat box)
 - Polling questions

Ground rules:

- Please mute your mic when not speaking to avoid accidental interruptions.
- Post your questions or comments any time into the chat.
- When posting questions, try to keep them concise, so we can get to as many as possible.
- During Q&A, as an alternative to typing your question in the chat, you will also be able to comment verbally by "raising your hand". Please wait until the moderator calls on you to avoid accidental interruptions.

SEPTA's Bus Revolution

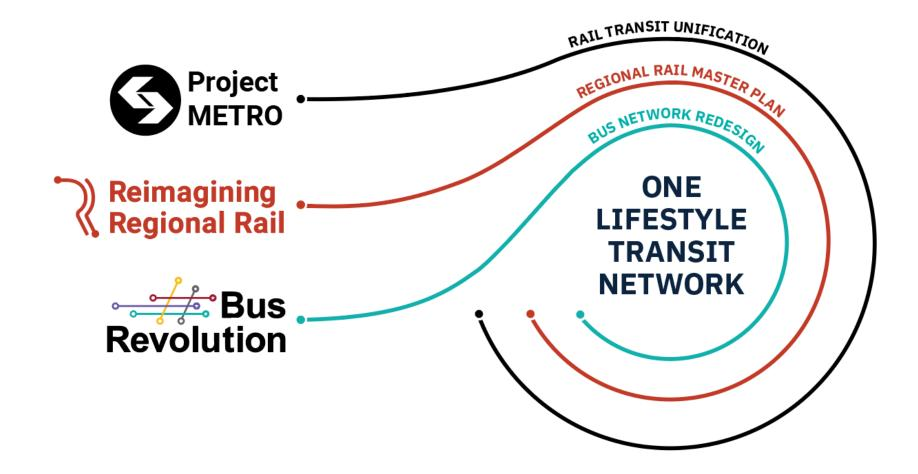


2

What is Bus Revolution

"Blank Slate" redesign of SEPTA's fixedroute bus network

SEPTA Forward – Key Projects

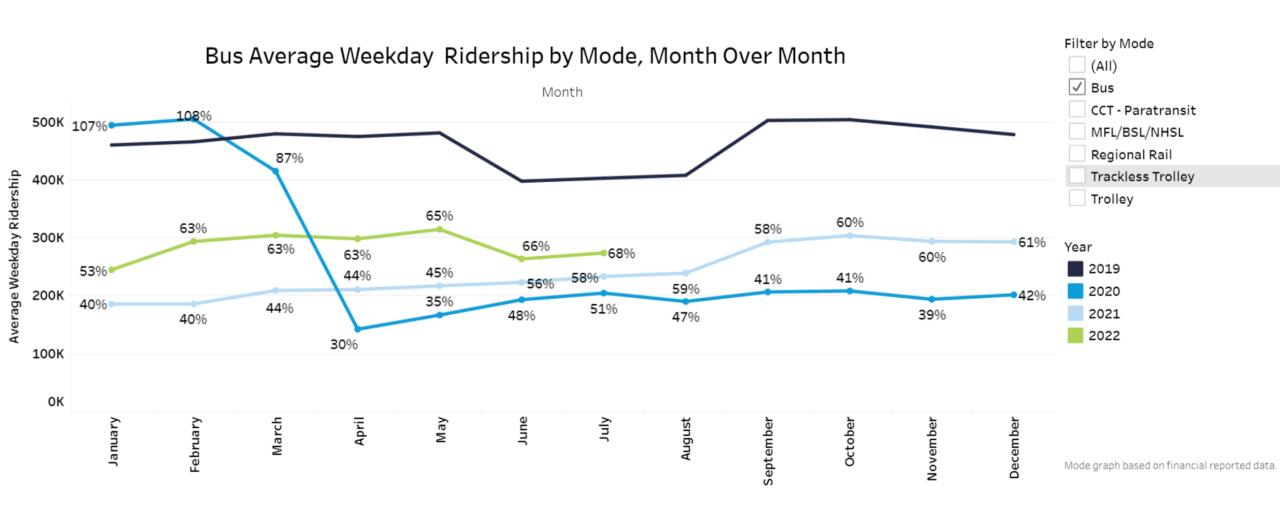


Why Now?

- SEPTA Forward all working together towards a more fully integrated network serving a wide variety of trips
- SEPTA has never looked at its network comprehensively before
- Between 2013 & 2019 ridership dropped 13%
 but operating costs went up 10%
- Elimination of transfer penalty in 2020 offers opportunity to rethink how people can use the system



Bus Ridership During Covid





Bus Revolution Project Goals



Put the Rider First

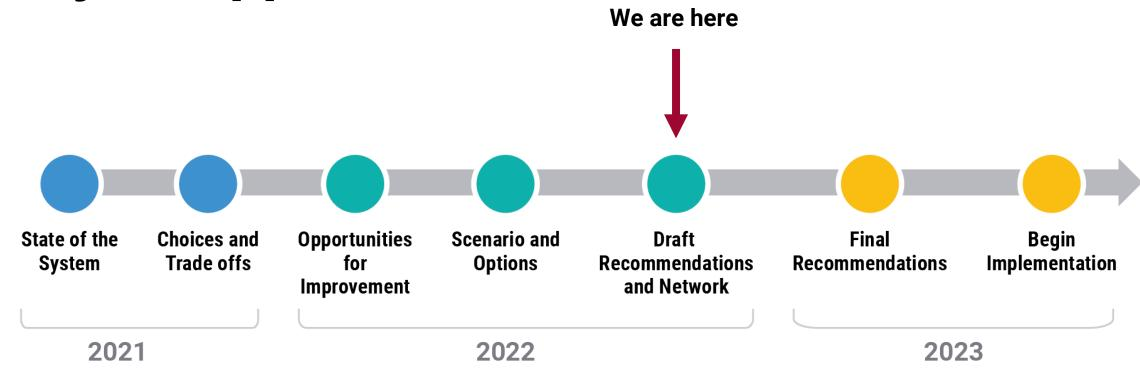


Increase Access to Opportunity




Build Trust with Reliable Service

Project Approach



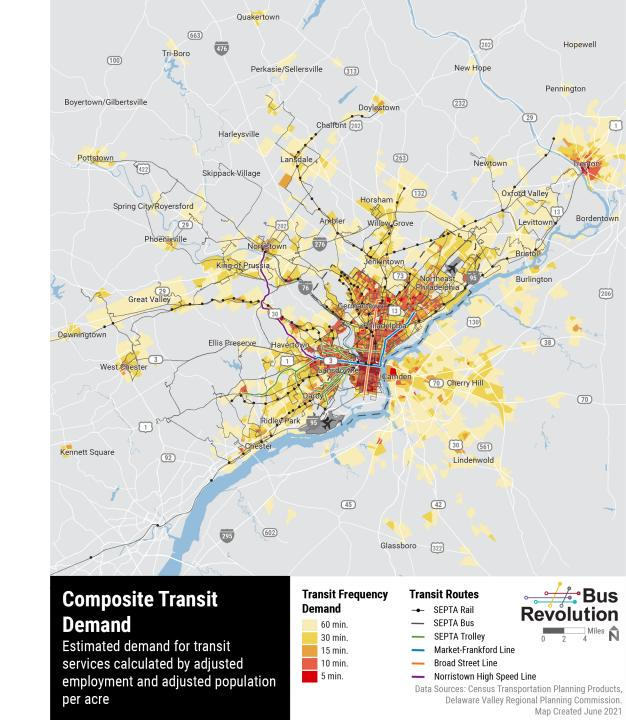


Introducing the Draft Bus Network



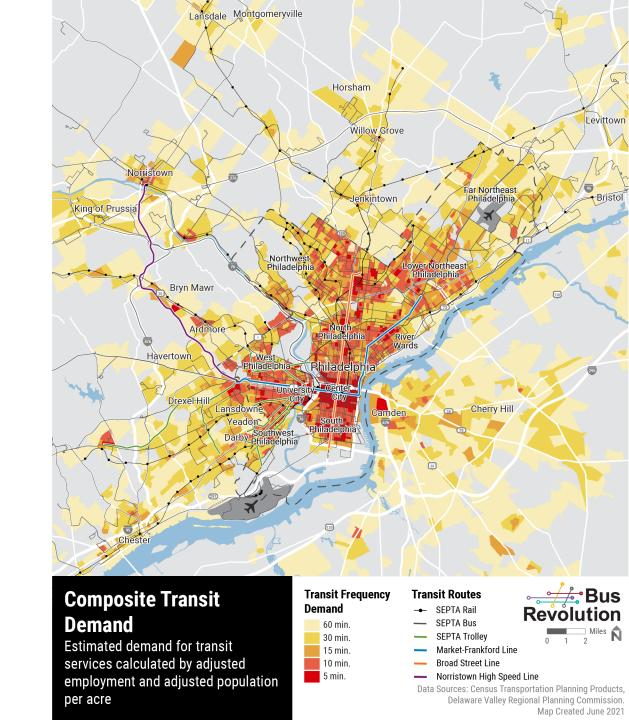


SEPTA's service area has one of the strongest markets for transit service in the country.



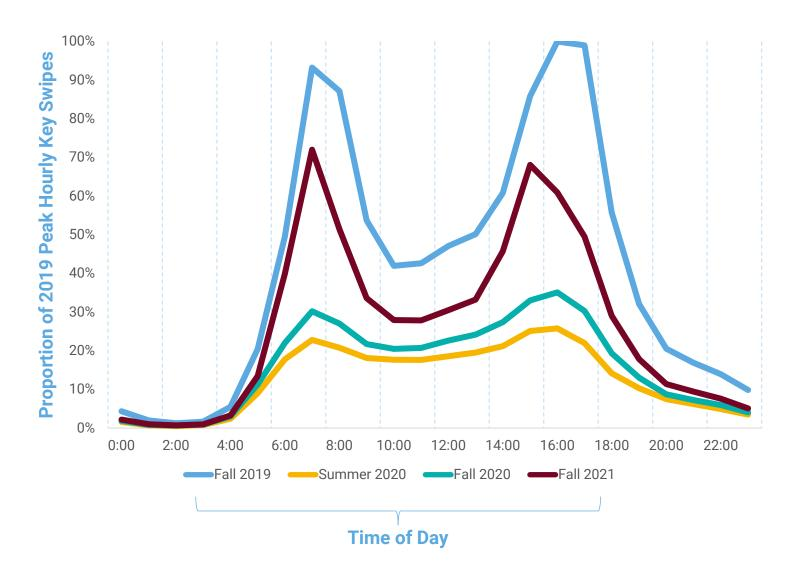


Stronger transit markets include Northeast Philadelphia, Glenside, Willow Grove, and Lower Bucks.





As demand softens during peak periods, it is growing stronger in the midday.





You told us you care about reliability, accessibility, and frequency.



SEPTA's Draft Bus Network: Strategic Approach



- More frequent
 bus service all day, every
 day
- More consistent schedules

- Straighter, more direct bus routes
- Better connections to other SEPTA services
- Introduces
 flexible on demand
 service in low
 ridership
 suburban
 areas

Understanding the MAX Series

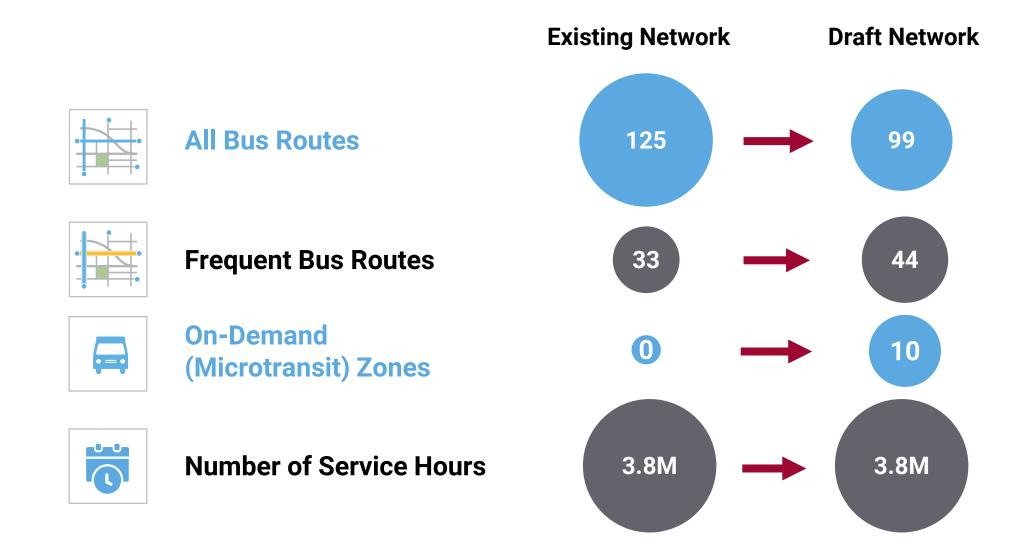
- The Bus Revolution uses the "MAX series" to talk about bus routes.
- MAX means the <u>maximum</u> time between buses. For example, a 10 MAX route will arrive at least every 10 minutes.
- All bus routes are described as:
 - 10 MAX15 MAXFrequent Bus Service
 - 30 MAX
 - 60 MAX



Bus Revolution defines a "frequent" bus route as one that operates every 15 minutes or better.



Bus Revolution Draft Network



Draft Bus Network

Includes:

Overall fewer routes

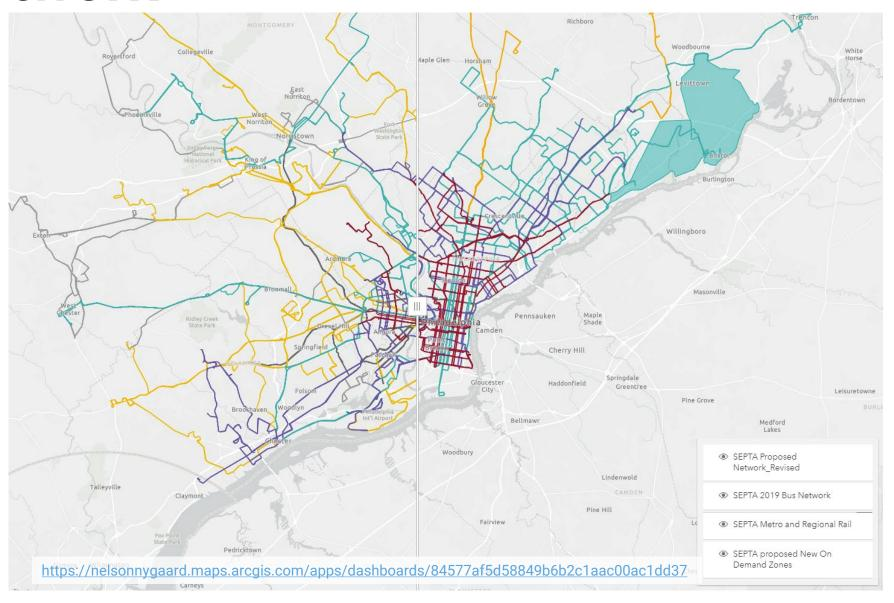
Straighter lines

More red & green routes


Fewer gold routes

Looks more like a grid

On-demand transit zones



Northeast Philadelphia



Highlights: Northeast Philadelphia

OFFICE

- 1. Travel locally with frequent buses on main roadways or corridors
 - More frequent bus service on primary corridors
 - Straighter bus routes faster, more direct travel
- 2. Travel regionally by connecting to one of SEPTA's transportation centers
 - Glenside Station
 - Willow Grove Mall
 - City Line Loop
 - Neshaminy Mall
- 3. Simplified and Streamlined Service Throughout the Region
 - Route 538 (existing Route 14) operates via Roosevelt Blvd on all trips 7 days/week
 - Route 532 (existing Route 19) operates on the same alignment on all trips
- 4. Use SEPTA On-Demand to get to important places in Lower Bucks with fewer people, jobs and activities

More Frequent Service Highlights

1. New 10 MAX Route 533 Connects Frankford TC and Olney TC

- Continuing service to Cedarbrook Plaza
- Combines existing Route 8 with western half of existing Route 18

2. New 15 MAX Route 540

- Combines and replaces existing Route 20 and Existing Route 50
- Terminates at Philadelphia Mills

New 30 MAX Route 542

New route provides all-day connection between NE Philly's important outer transit centers:
 Neshaminy Mall, Parx Casino, Philadelphia Mills, City Line Loop

4. More Frequent Crosstown Service

- Cottman Avenue: Route 543 (30 MAX) & Route 535 (15 MAX)
 - Route 535 operates via Rising Sun Avenue
- Rhawn Street: Route 545 (30 MAX)
- Grant Avenue: Route 547 (30 MAX)

New Regional Connections Highlights

- 1. New 30 MAX Connection to Glenside Station via Cottman Avenue (Route 543)
- 2. New 30 MAX Connection to Glenside Station via Rhawn Street (Route 545)
- 3. New 30 MAX Connection to Willow Grove via Grant Avenue (Route 547)

Tradeoff for better crosstown service: some routes no longer provide one-seat ride service to Frankford Transportation Center

Streamlined and Other Service Highlights

- 1. Midday maximum wait-times are the same 7 days/week
 - Exception is 10 MAX, which will drop to 15 MAX on weekends
- 2. All proposed routes operate the same way on all trips 7 days/week
- Occasionally served portions of routes 14, 20, 50, 128, 129, and others are served by new routes
 - E.g. Route 551 on Southampton and Route 549 on Red Lion replaces occasionally operated service patterns of Route 14
- 4. Shortened Route 534 (15 MAX) to Somerton Station
 - Today's Route 58
 - Investigating areas near Street Road where we can extend this route.

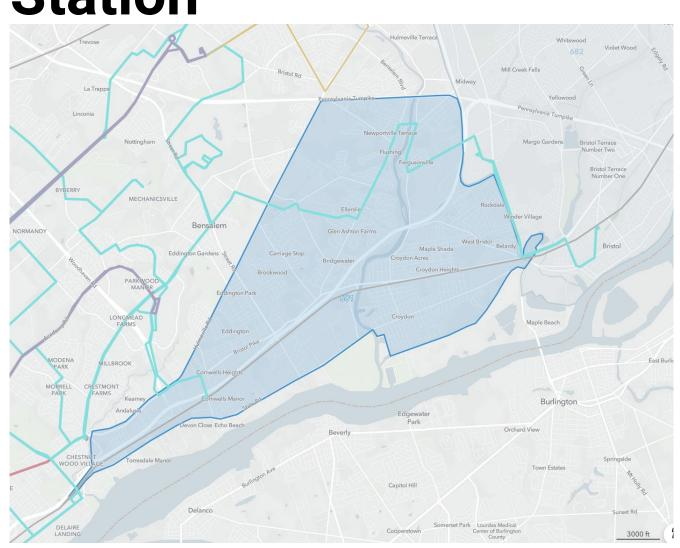
SEPTA On-Demand

- Flexible On-Demand transit service
- Riders request a ride when they want to travel and be picked up, say 30 minutes after they request a trip
- Riders walk to the nearest corner or intersection
- Use smaller, wheelchair accessible vehicles
- Pay the same fare as traditional SEPTA bus service (use Key Card for free transfer)
- Travel anywhere within the designated zone or connect to other SEPTA services




SEPTA On-Demand: Lower Bucks/Torresdale Station

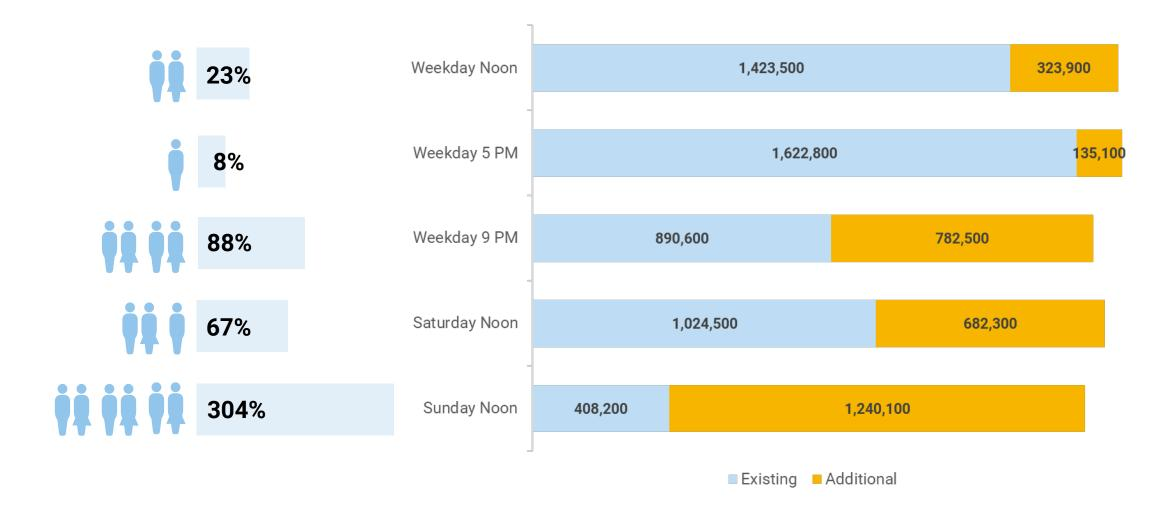
- 30 MAX Service south and east of the Pennsylvania Turnpike, Hulmeville Road, City Line Loop, and Torresdale Station
- 30 MAX Route 604 (existing Route 129) operates within zone and connects City Line Loop to Bristol Center
- Use SEPTA On-Demand for local trips within Cornwells Heights, Croydon, Bridgewater and Eddington Park



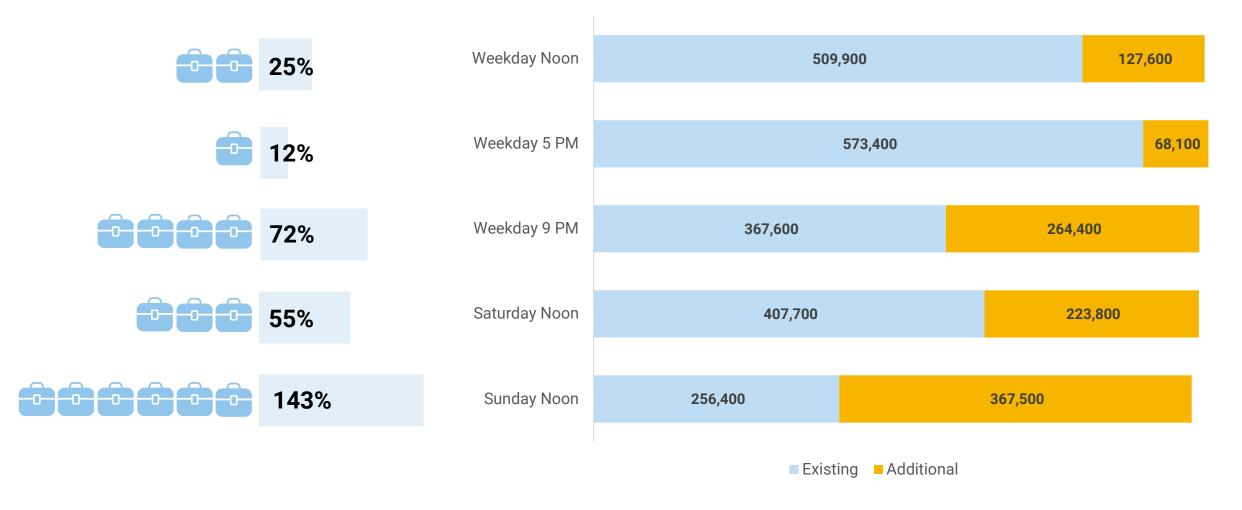
Outcomes and Benefits



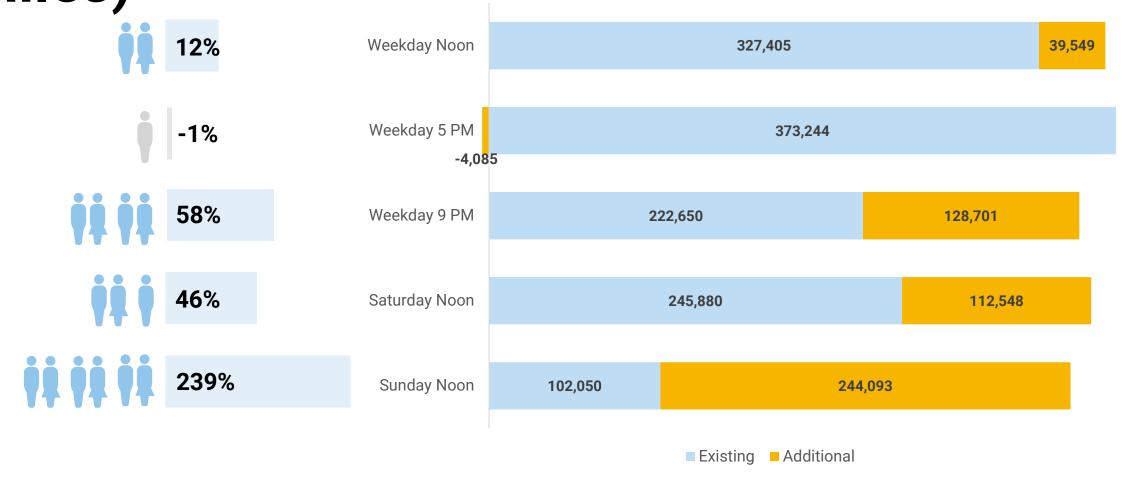
Additional people within ¼ mile of Frequent Transit



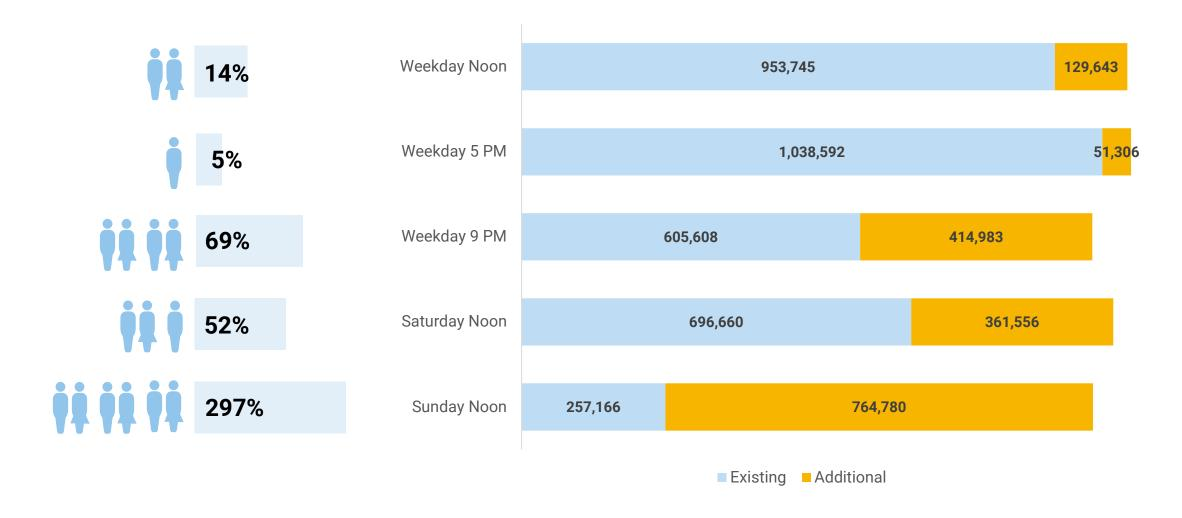
Additional jobs within ¼ mile of Frequent Transit



Draft network increases access to frequent transit for low-income residents (within ¼ miles)



Draft network increases access to frequent transit for minority residents (within ¼ mile)



Learn More



How to Learn More

- 1. Talk to us at an open house
- 2. Participate in a virtual meeting
- Visit the website
- 4. Invite the Bus Revolution team to one of your meetings



Tell us what you think.









Talk to Us at an Open House

Date	Location	
10/18 Tue	Montgomery County-Norristown Library	
10/19 Wed	Phoenixville Rec Center	
10/20 Thu	American Legion #366 (Fox Chase)	
10/25 Tue	Vogt Rec Center	
10/26 Wed	Cliveden Carriage House	
10/28 Fri	Finnegan Rec Center	
11/3 Thu	Peak Center - North Penn Commons	
11/3 Thu	Chester City Hall	
11/5 Sat	East Passyunk Community Center	

Date	Location	
11/9 Wed	Lucien Blackwell Community Center	
11/10 Thu	Bucks County Community College (Bristol)	
11/10 Thu	Kingsessing Rec Center	
11/12 Sat	Upper Darby Free Library Municipal Branch	
11/15 Tue	Lower Merion Administration Building	
11/16 Wed	Indian Valley Public Library	
11/16 Wed	The Liacouras Center	
12/1 Thu	Greater Olney Library	
12/8 Thu	SEPTA, 1234 Market St.	

Participate in a Virtual Community Conversation

Date and Time	Time	Focus Area
Monday, October 17	6:30 PM - 7:30 PM	Chester & Delaware Counties
Monday, October 24	6:30 PM - 7:30 PM	Northeast Philadelphia
Monday, November 7	6:30 PM - 7:30 PM	Northwest Philadelphia
Monday, November 14	6:30 PM - 7:30 PM	South Philadelphia
Monday, November 21	6:30 PM - 7:30 PM	Bucks & Montgomery Counties
Monday, November 28	6:30 PM - 7:30 PM	West Philadelphia
Monday, December 5	6:30 PM - 7:30 PM	North Philadelphia
Monday, December 12	6:30 PM - 7:30 PM	Center City

Visit our website





SYSTEM MAP

The SEPTA system map shows all routes color coded by frequency. View the map online or pick up a printed version.



INDIVIDUAL ROUTES

Look up your bus route to see if it's changed. These information sheets show any proposed changes to each specific route, frequency, or schedule.



Compare your current trip with the proposed network in the Transit App.



WEBSITE

Visit our website for all this information and more! You'll find more information about the proposed changes and how to give feedback.





Your ride is about to get more reliable.



Find out what we're proposing.





Other Events

- Focus groups with specific rider groups
 - Older adults
 - People with disabilities
 - Spanish and Chinese speakers
 - Parents of school aged children
- Targeted meetings with specific geographic areas
 - Places and communities with lots of changes
 - Communities / areas where on-demand (microtransit) service proposed

