



#### SEPTA Forward: SEPTA Bus Revolution

Virtual Community Conversation: Bucks County & Montgomery County

### Agenda

#### 1 Welcome

- 2 Intro to SEPTA's Bus Revolution
- **3** Draft Bus Network
- 4 Introducing Microtransit
- 5 Bucks County & Montgomery County
- 6 Q&A
- 7 Next Steps




# Your ride is about to get easier.

See how SEPTA's bus network is changing!



### Welcome



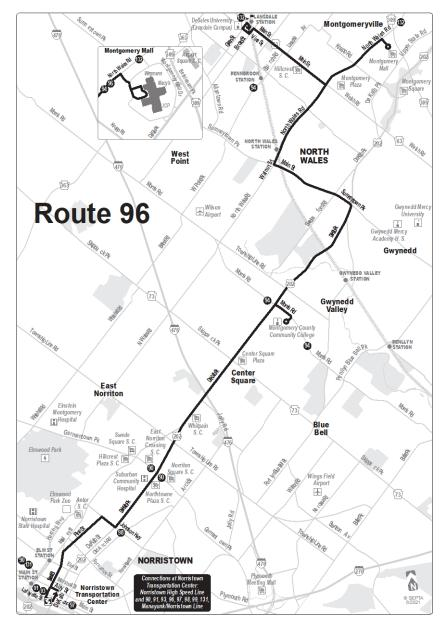
### **Ice Breaker time!**

**Share in the chat:** Your name and neighborhood

#### **Registration Question:**

What bus route(s) do you take most frequently?

- Most popular:
  - Route 44 (5<sup>th</sup> & Market to Ardmore)
  - Route 55 (Willow Grove and Doylestown to Olney Transportation Center)
  - Route 96 (Lansdale to Norristown Transportation Center)
- Also popular: Routes 22, 27, 94, 95, 58, 99



SEPTA Bus Route 96

### **Purpose of our Conversation Today**


#### We're here together to:

- Catch you up on the Bus Revolution
- Discuss how the Draft Network would affect travel in Bucks & Montgomery Counties
  - Presentation & Interactive Map
  - Polling Questions
  - Q&A Ask us about your route! (Chat box)

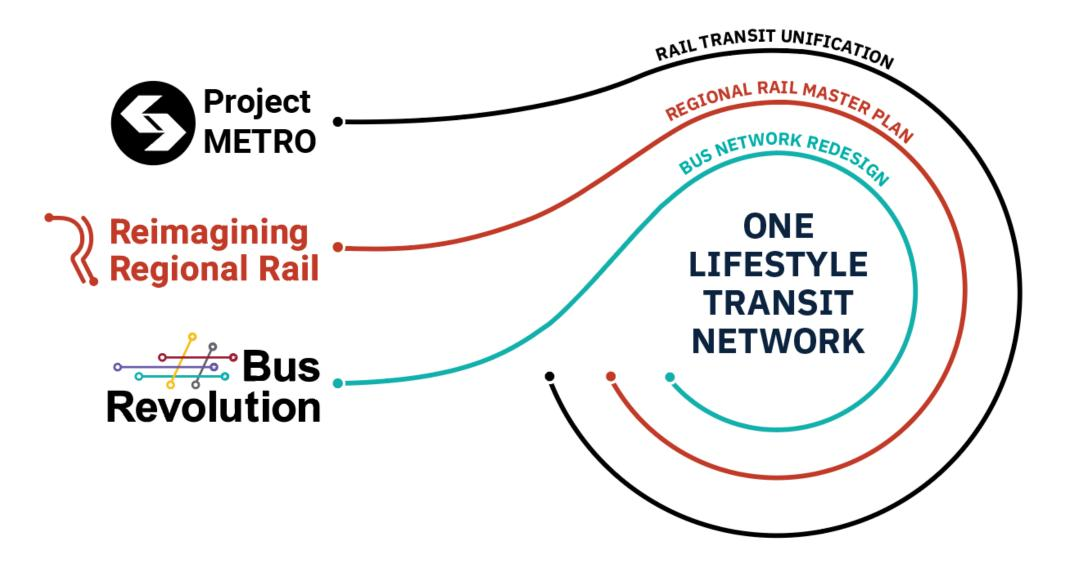
#### Ground rules:

- Please remain muted to avoid accidental interruptions.
- Post your questions or comments any time into the chat. We will respond to questions after the presentation.
- When posting questions, try to keep them concise, so we can get to as many as possible.

### Septa Forward: Bus Revolution



### **SEPTA Forward – Key Projects**



## 

"Blank Slate" redesign of SEPTA's fixedroute bus network

### Why Now?

- SEPTA Forward emphasizes a more fully integrated network
- SEPTA has never looked at its network comprehensively before
- Transfer penalty eliminated in 2020
- Between 2013 & 2019 ridership dropped 13% but operating costs went up 10% while service got slower and less reliable
- Post covid ridership is down 30-40%



### **Bus Revolution Project Goals**



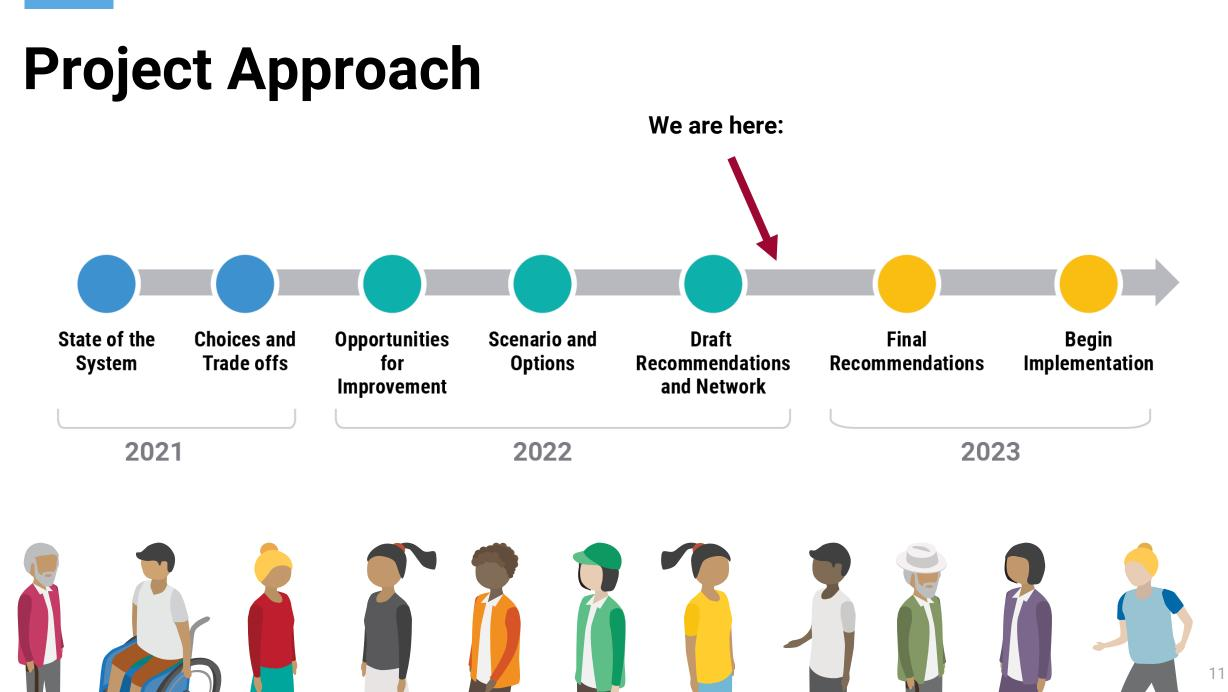


Increase Access to Opportunity

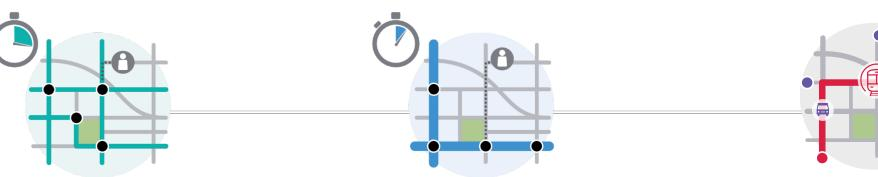


**Build Trust with Reliable Service** 

**Put the Rider First** 



### SEPTA's Draft Bus Network: Strategic Approach



 More frequent bus service and more consistent schedules  Straighter, more direct bus routes Better

 connections
 so people
 can get
 further, faster

Focusing

 resources on
 higher
 ridership
 routes in
 higher
 demand
 areas

 On-Demand service in some lowerdemand areas

### **Draft Bus Network**

Includes:

**Overall fewer routes** 

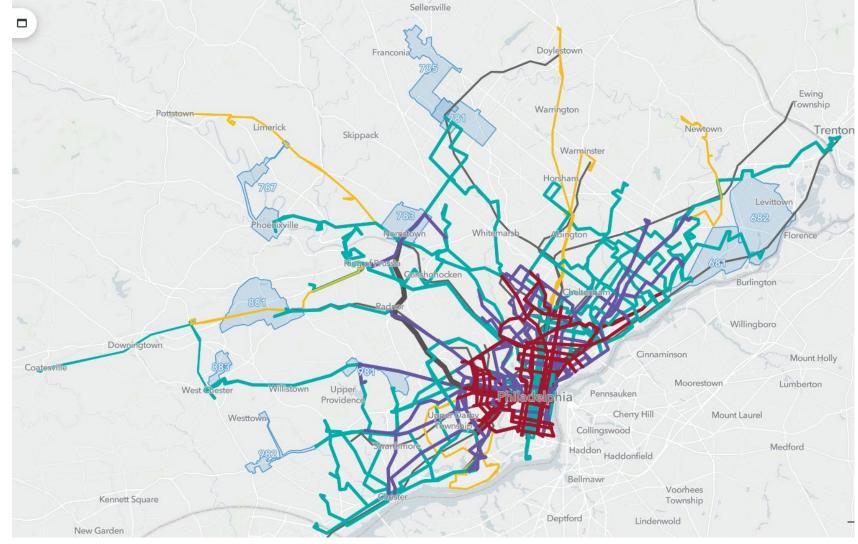
Straighter lines

More frequent routes

Fewer gold (60 MAX) routes


Looks more like a grid

On-demand transit zones



https://nelsonnygaard.maps.arcgis.com/apps/dashboards/84577af5d58849b6b2c1aac00ac1dd37

### Introducing Microtransit



### Microtransit: What is it?

- Zone-based, on-demand service
- Point-to-point trips
- Technology-enabled (app-based) or call center option
- SEPTA vehicles and operators
- Transit fares



### **Microtransit: How It Works**



Passenger books and pays for their trip



Computer program assigns trip to vehicle and schedules trip



Computer lets rider know when vehicle will arrive and confirms pick up location



Rider walks or rolls to pick up location

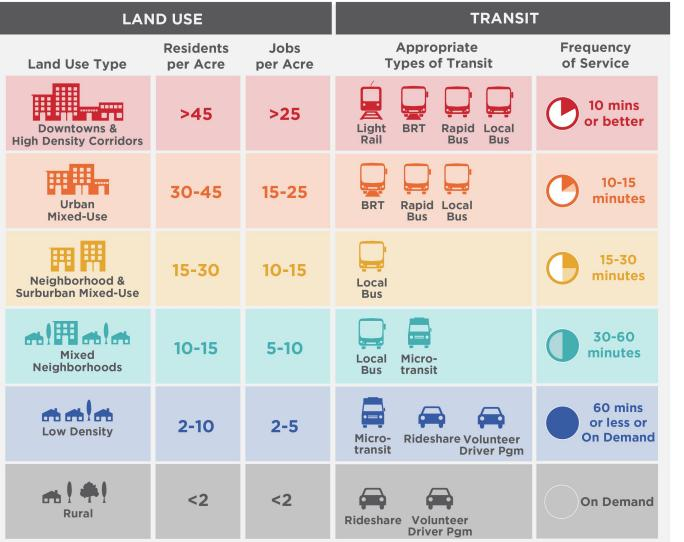


Rider gets picked up by transit vehicle (van or small bus). Other riders may be on board.



Rider gets dropped off at location. Trip is complete

### **Microtransit: Where It Works**



- Most successful when implemented in mixed neighborhoods and low-density areas
  - Residents per acre at 15 or less
  - Jobs per acre at 10 or less
- Becomes a less competitive service in moderate- to high-density areas where there are mixed land uses and greater demand/need for fixed-route transit service
- Replace low productivity fixed routes,
   4-7 passengers per revenue hour

**INTRODUCING MICROTRANSIT** 

### How is it different?



	Fixed Route	Paratransit	SEPTA On-Demand (Microtransit)
Where will I be picked up or dropped off?	Bus Stop	Front Door	Front Door or Nearby Intersection
Where can I ride?	Trips must begin or end <b>at fixed-route</b> <b>bus stop</b> .	Trips must begin/end within 3/4 mile of a fixed route stop.	Trips must begin/end within defined on-demand zone.
Do I need to book a ride in advance?	<b>No advance</b> <b>booking</b> is required.	Booking at least a day in advance is required.	Service can be booked <b>the same day</b> the trip is taken.
Who can ride?	<b>Anyone</b> can ride.	<b>Pre-approved</b> customers only.	<b>Anyone</b> can ride.
Is the service ADA-accessible?	<b>Wheelchair</b> Accessible	Wheelchair Accessible + Assistance Provided Wheelchair Accessible	
Will I share a ride with another passenger?	Yes	Sometimes Sometimes	
What is the fare?	Adult Cash \$2.50 one-way Key Card \$2.00 w/ free transfer	Adult <b>Cash</b> \$5.25 one-way	Adult Cash \$2.50 one-way Key Card \$2.00 w/ free transfer

0

### **Tradeoffs of On-Demand Service:**

#### Convenience

- Schedule trip when need it
- App estimates pick up and drop off time
- Can track trip in real-time and sync
   with scheduled fixed route service

#### Flexible Service

- Easier to take short trips
- Smaller, accessible vehicles
- Accommodate suburban land use
- Better Match Service with Demand
- Improved accessibility


#### Digital Divide

 Trips can be made by phone, but is most convenient with smart phones

#### Learning Curve

- Less visible information (signage) about service
- Need to invest in marketing, outreach, and travel training
- Less predictable
  - Shared ride service, so travel time may vary

### **Bus Revolution in Bucks County**

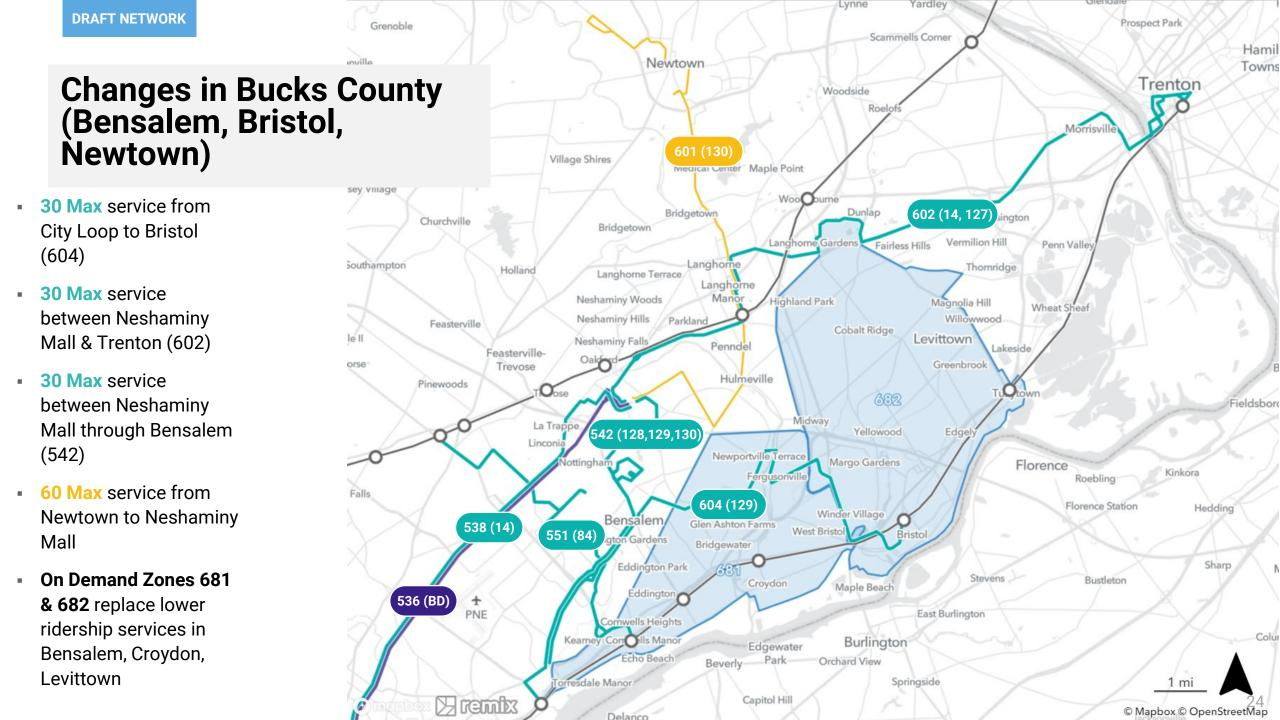


### **Understanding the MAX Series**

- The Bus Revolution uses the "MAX series" to talk about bus routes.
- MAX means the <u>maximum</u> time between buses. For example, a 10 MAX route will arrive at least every 10 minutes.
- All bus routes are described as:
  - 10 MAX l
  - 15 MAX Frequent Bus Service
  - 30 MAX
  - 60 MAX

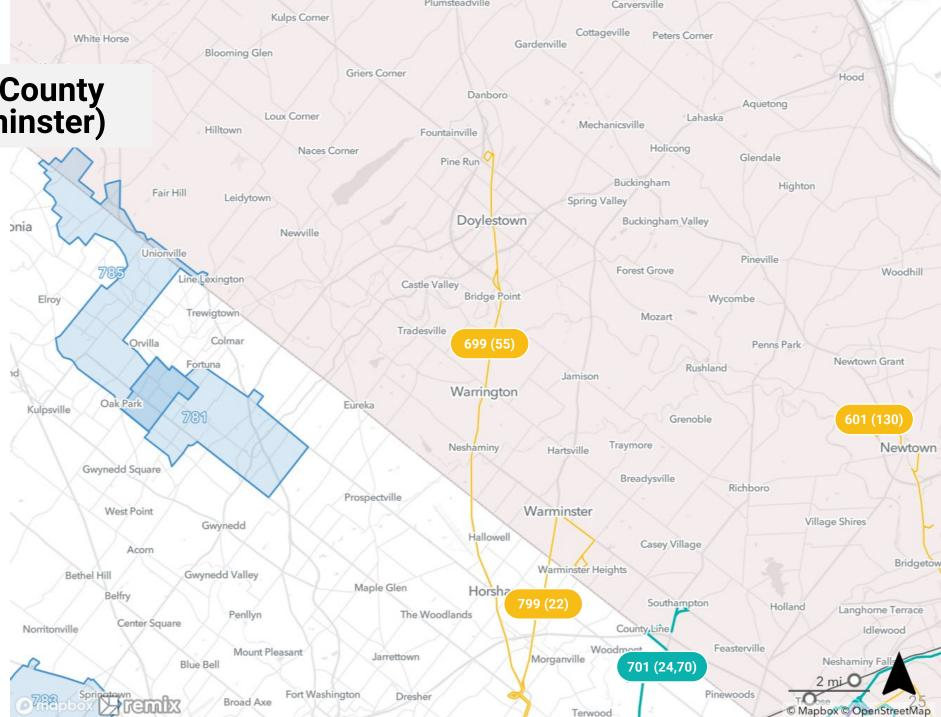


Bus Revolution defines a "frequent" bus route as one that operates every 15 minutes or better.



#### Changes in Bucks County (Doylestown/Warminster)

- 60 Max service Olney Transportation Center to Doylestown (699)
- 60 Max service from Warminster to Olney Transportation Center (799)
- 30 Max service from Southampton to Fern Rock Transportation Center (701)
- On Demand Zones 785
   replace Route 132
   around Telford



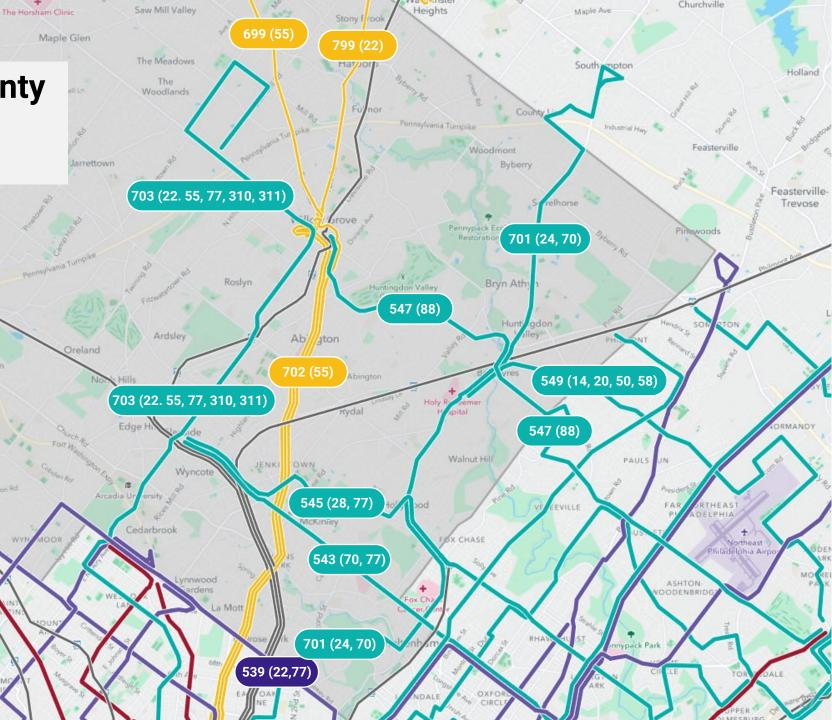
### Bus Revolution in Montgomery County



#### **DRAFT NETWORK**

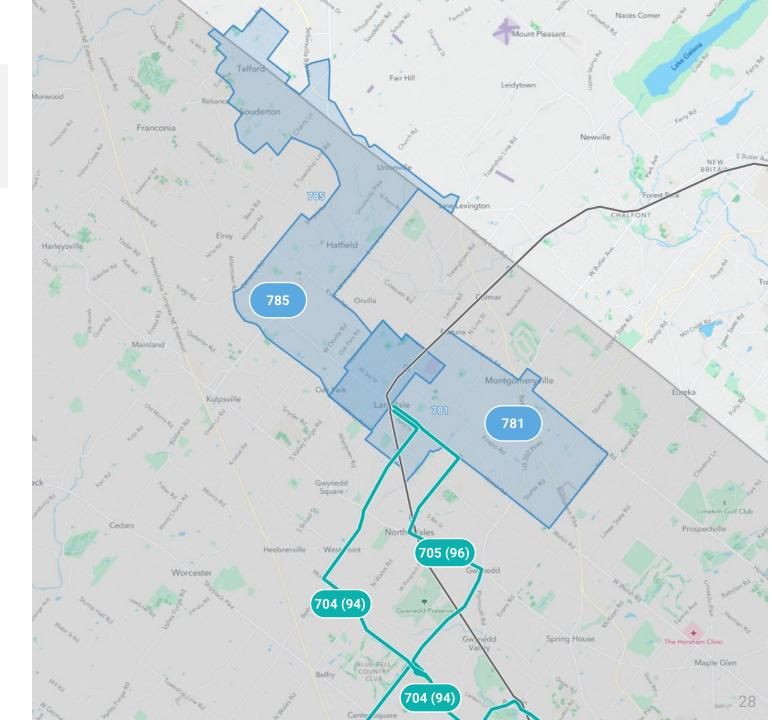
#### Changes in Montgomery County (Willow Grove, Bethayres, Glenside, Cedarbrook)

- 15 Max service from Chestnut Hill to Frankford TC via Cheltenham Ave (539)
- 30 Max service between Glenside Station and Cottman Ave (543)
- 30 Max service between Glenside Station and Rhawn Street (545)
- 30 Max service between Olney and Horsham via Easton Rd (542)
- 30 Max service between Willow Grove and City Line Loop/Grant Ave (547)
- 30 Max service between Holy Redeemer Hospital and City Line Loop (549)
- 30 Max service between Olney and Southampton (701)
- 3x 60 Max service from Olney to Willow Grove via Old York Road (699, 702, 799)



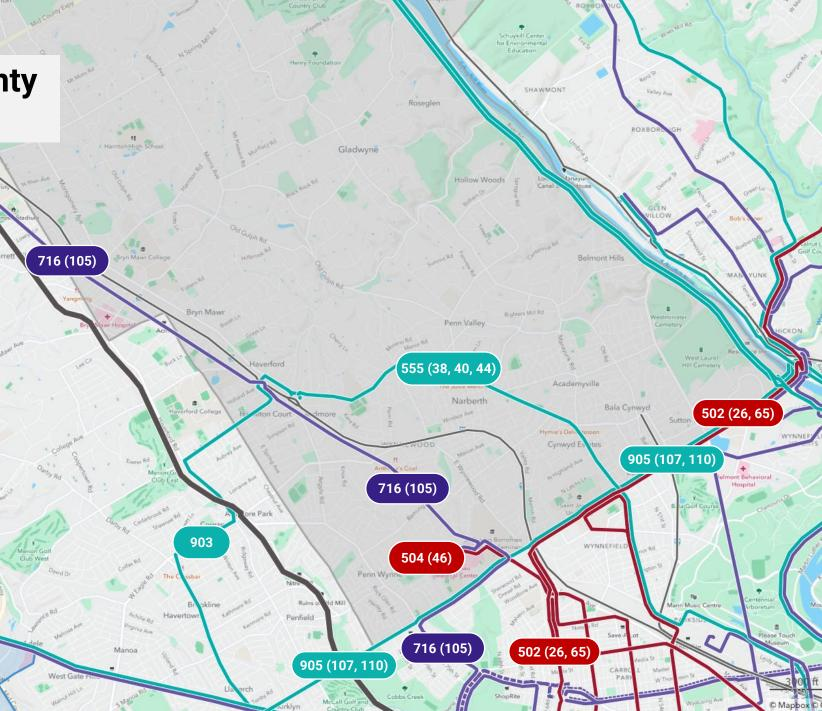
#### Changes in Montgomery County (Telford, Lansdale, Montgomeryville)

- 30 Max service between Lansdale and Chestnut Hill (704)
- **30 Max** service between Lansdale and Norristown (705)
- On Demand Zones 781 and 785 replace lower ridership services in Montgomeryville, Lansdale, Hatfield, and Telford



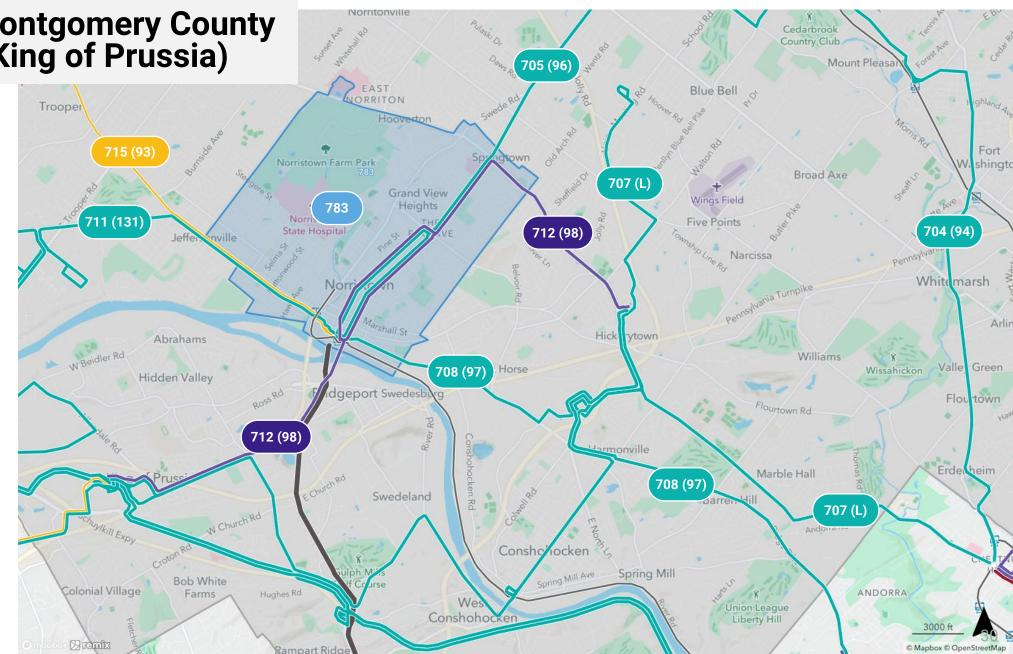
#### **Changes in Montgomery County** (Lower Merion)

- 10 Max service between Lankenau Hospital and Baltimore Ave @ 59<sup>th</sup> St (502)
- 10 Max service between 69<sup>th</sup> Street and Fern Rock TC via City Ave Lankenau Hospital and Baltimore Ave @ 59<sup>th</sup> St (504)
- 15 Max service between Radnor and 69<sup>th</sup> Street via Lancaster Ave (716)
- 30 Max service between Ardmore and City Hall (555)
- 30 Max service between Ardmore and Airport (903)
- 30 Max service between Lawrence Park and Wissahickon via City Ave (905)



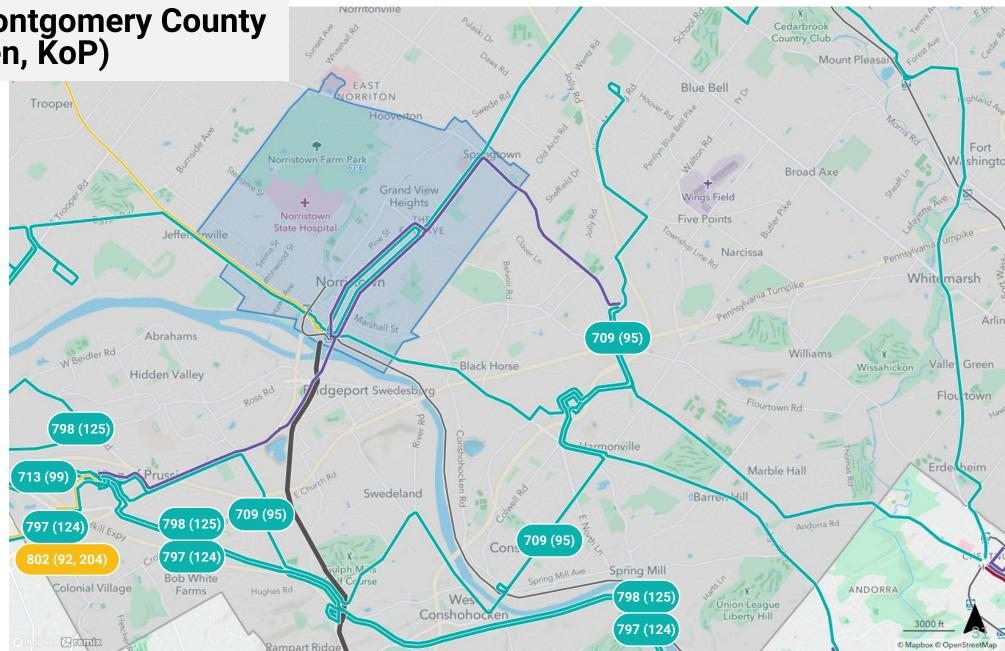
### Changes in Montgomery County (Norristown, King of Prussia)

- 15 Max service between KoP and Plymouth Meeting Mall via Norristown (712)
- 30 Max service between Lansdale and Norristown (705)
- 30 Max service between Norristown and Allegheny Ave Loop (708)
- 30 Max service between . Blue Bell and Chestnut Hill via Metroplex (707)
- 30 Max service between Lansdale and Chestnut Hill (704)



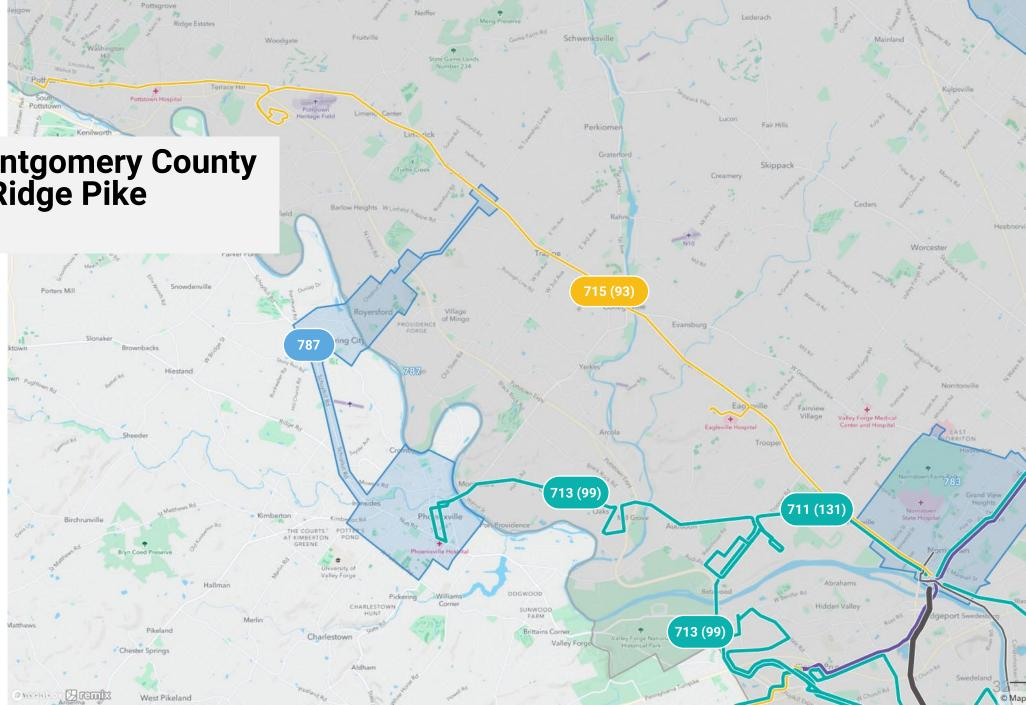
### Changes in Montgomery County (Conshohocken, KoP)

- 30 Max service between Valley Forge and 30<sup>th</sup> Street via KoP (798)
- 30 Max service between **Dekalb Pike Corridor and** Wissahickon TC (797)
- 30 Max service between KoP and Plymouth Meeting Mall via Gulph Mills and Conshocken (709)
- 30 Max service between Phoenixville and KoP (713)
- 60 Max service between KoP and Exton Square Mall (802)




# Changes in Montgomery County (Phoenixville, Ridge Pike Corridor)

- 30 Max service between Phoenixville and KoP (713)
- 30 Max service . between Audubon Rd and Norristown (711)
- 60 Max service between Pottstown and Norristown (715)
- **On Demand Zone 787** . replaces lower ridership service between Phoenixville, Spring City, and Ridge Pike @ Township Line Road



### Polling and Q&A



### **Menti Poll**

- Visit menti.com
- Enter code:

### 2766 1407



### **Next Steps**



### How to Learn More

- 1. Talk to us at an open house
- 2. Participate in a virtual meeting
- 3. Visit the website *www.SEPTAbusrevolution.com*



#### Tell us what you think.





Attend a Community Open House



### Talk to Us at an Open House

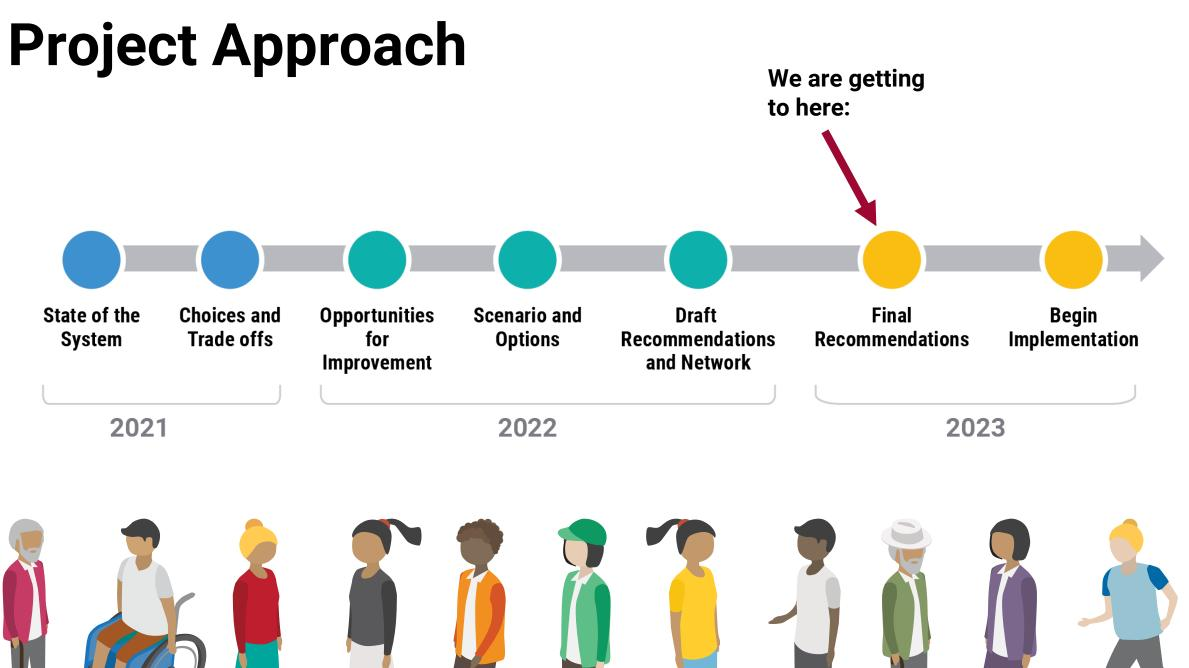
Date	Location	
<mark>10/18 Tue</mark>	Montgomery-Norristown Public Library	
<del>10/19 Wed</del>	Phoenixville Rec Center	
<del>10/20 Thu</del>	American Legion #366 (Fox Chase)	
<del>10/25 Tue</del>	Vogt Recreation Center	
<del>10/26 Wed</del>	Cliveden Carriage House	
<del>10/28 Fri</del>	Finnegan Rec Center	
<mark>11/3 Thu</mark>	<mark>Peak Center - North Penn Commons</mark>	
<del>11/3 Thu</del>	Chester City Hall	
<del>11/5 Sat</del>	East Passyunk Community Center	
11/9 Wed	Lucien Blackwell Community Center	

Date	Location	
<mark>11/10 Thu</mark>	Bucks-County Community College (Bristol)	
11/10 Thu	Kingsessing Rec Center	
11/12 Sat	Upper Darby Free Library Municipal Branch	
<mark>11/15 Tue</mark>	Lower Merion Administration Building	
<mark>11/16 Wed</mark>	Indian Valley Public Library	
11/16 Wed	The Liacouras Center, Temple University	
11/30 Wed	Esperanza Arts Center	
12/1 Thu	Greater Olney Library	
12/5 Mon	West Chester Borough Hall	
12/6 Tue	Roxborough Memorial Hospital	
12/8 Thu	SEPTA, 1234 Market St.	

#### Check for updates at septabusrevolution.com

# Participate in a Virtual Community Conversation

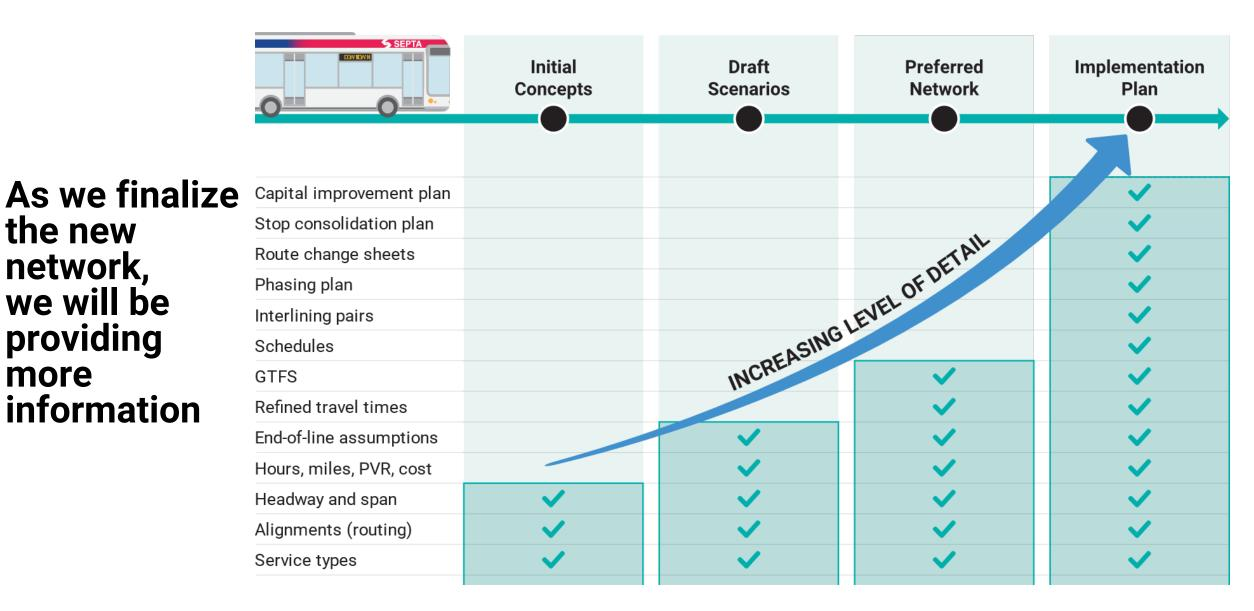
Date and Time	Time	Focus Area
Monday, October 17	<del>6:30 PM – 7:30 PM</del>	Chester & Delaware Counties
Monday, October 24	<del>6:30 PM – 7:30 PM</del>	Northeast Philadelphia
Monday, November 7	<del>6:30 PM – 7:30 PM</del>	Northwest Philadelphia
Monday, November 14	<del>6:30 PM – 7:30 PM</del>	South Philadelphia
Monday, November 21	<mark>6:30 PM – 7:30 PM</mark>	Bucks & Montgomery Counties
Monday, November 28	6:30 PM – 7:30 PM	West Philadelphia
Monday, December 5	6:30 PM – 7:30 PM	North Philadelphia
Monday, December 12	6:30 PM – 7:30 PM	Center City



the new

more

network,



### Join the Revolution! septabusrevolution.com

